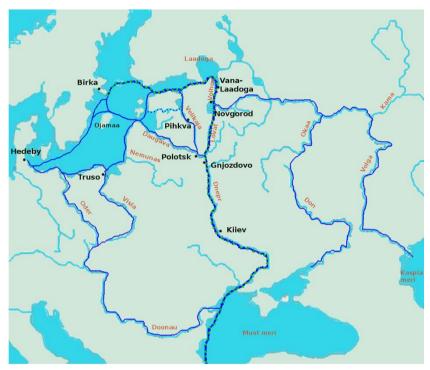


MAP 042

Area of Nyenskans site is a small part of SPb World Heritage Site



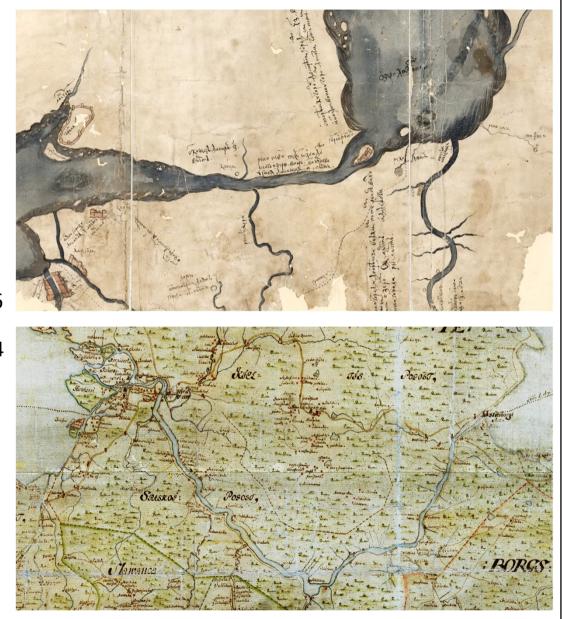
Trade route from the Varangians to the Greeks

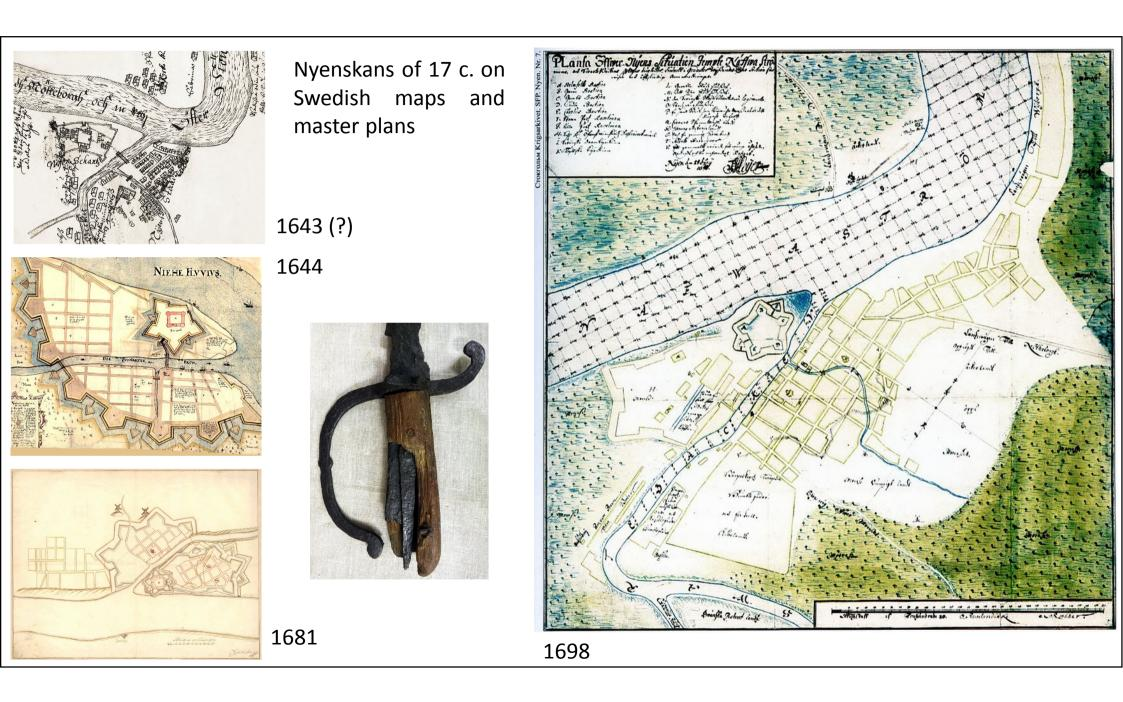
1656

1678-1704














1970s




1880s 1984



Memory of Nyenskans in the 19th-21st c.











Discoveries: the history of the site before Nyenskans

Neolithic settlement place



Cape settlement.


Fortress Landskrona.















Discoveries: the history of the Nyenskans

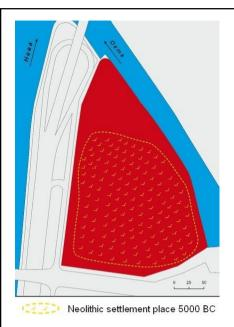


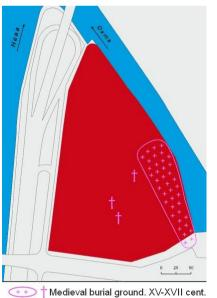


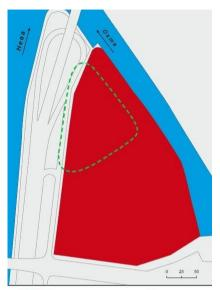









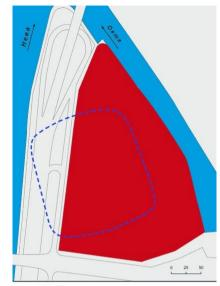




Cape settlement. XIII(?) cent.

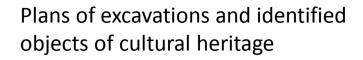


Fortress Nyenskans. The end of 17th cent.



Fortress Landskrona. 1300-1301



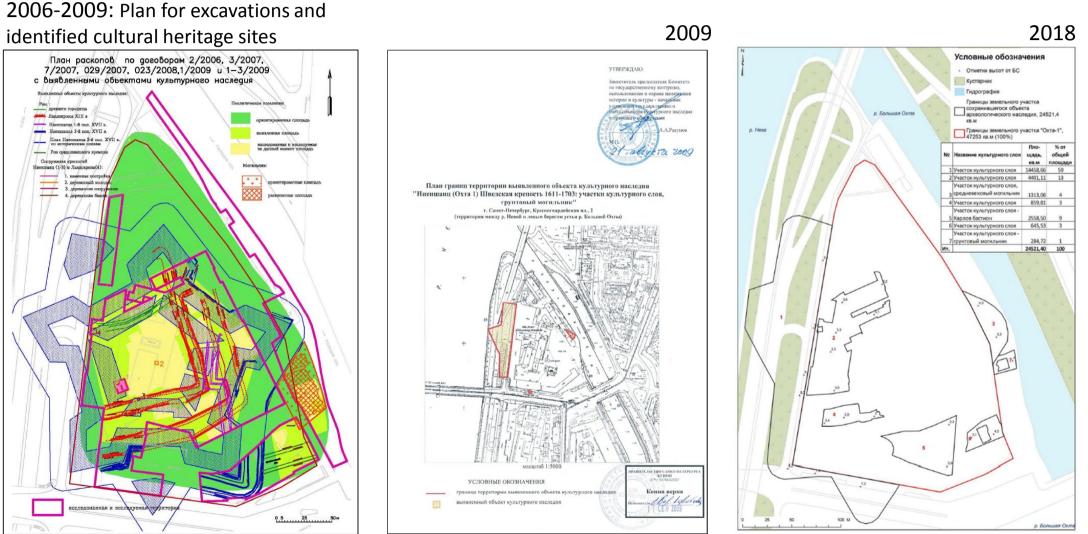




The cancellation of the construction of Gazprom's skyscraper on the Okhta Cape and its erection in Lakhta



Aspiration of Gazprom to reduce the protected areas of the Okhta Cape



Okhta Cape in the cultural landscape of the Neva banks





Okhta Cape is one of the elements of Genius loci of Sankt-Petersburg




Ideas and concepts of the archaeological museum on the Okhta Cape (2010-2011)






The project of a multifunctional complex with an oceanarium and an archaeological museum on the Okhta cape. Architect Yuri Mityurev. 2018







🔞 ооо «студио-амм»