
Dr Claus-Peter Echter Secretary General of CIVVIH, ICOMOS - Germany

# Safeguarding of Public Spaces in German Historic Cities and World Heritage Sites



Juni 2016 International Conference of CIVVIH Sub Committee for Central and Eastern Europe

Figure 1: Berlin, Gendarmenmarket - Gendarmenmarkt



© Berlin Partner / FTB-Werbefotografie

2

Figure 2: Depiction of Munich, Michael Wolgemut, 1493



Figure 3: Munich the Oldest Part of the City, Maquette in Wood, Jakob Sandtner, 1570


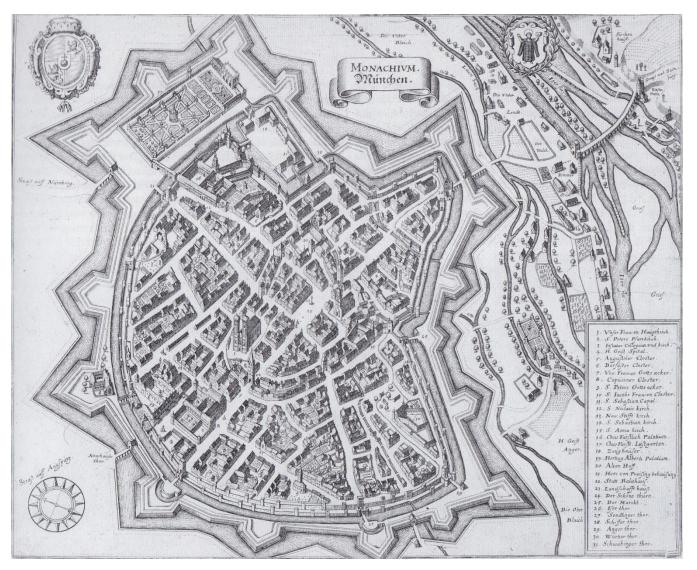


Figure 4: City Plan of Munich, Matthäus Merian, 1644



International Conference of CIVVIH Sub Committee for Central and Eastern Europe © Dr Claus-Peter Echter

## Figure 5: Innercíty of Munich

1945





2014

© Gert Goergens

Figure 6: Munich, Marian Square - Marienplatz



Figure 7: Munich, Marian Square - Marienplatz



Figure 8: Munich, Food Market - Viktualienmarkt



Figure 9: Munich, Food Market - Viktualienmarkt



Figure 10: Munich, Food Market - Viktualienmarkt




Figure 11: Munich, Gaertner Square - Gärtnerplatz



Figure 12: Munich, Gaertner Square - Gärtnerplatz



Figure 13: Munich, Cattle Market - Rindermarkt

14




Figure 14: Munich, Cattle Market - Rindermarkt

15



Figure 15: Munich, Max-Joseph Square – Max-Joseph-Platz



Figure 16: Munich, Max-Joseph Square – Max-Joseph-Platz




Figure 17: Munich, Max-Joseph Square – Max-Joseph-Platz



Figure 18: Munich, Wittelsbacher Square – Wittelsbacherplatz



Figure 19: Munich, Wittelsbacher Square – Wittelsbacherplatz



Figure 20: Munich, Pedestrian Zone: Kaufingerstraße/Neuhauser Straße



Figure 21: Old town of Regensburg



© Peter Ferstl

Figure 22: Regensburg, Map Ensemble Old Town

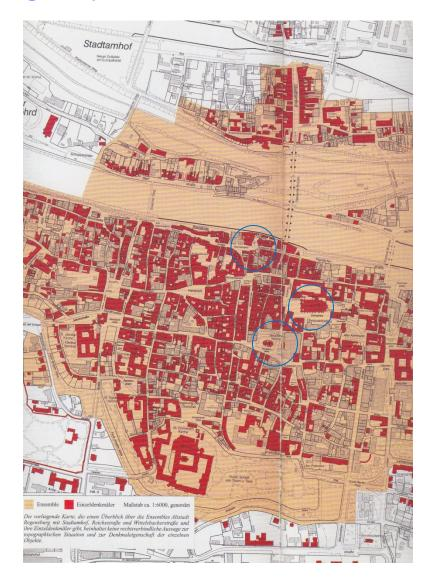


Figure 23: Regensburg, Cathedral Square - Domplatz



© 2002-2005 kubische-panoramen.de

Figure 24: Regensburg, Fish Market - Fischmarkt



Figure 25: Regensburg, New Parish Square - Neupfarrplatz



© Karsten Dörre